

Table of Contents

Development Contribution Area	3
Purpose	3
Period of the plan	4
Operation of DCP	4
Application requirements	4
Items included in the plan	4
Estimated costs	6
Method of calculating contribution	7
Priority and timing of delivery	8
Payment of contributions	9
Review	9
Annexes	10
Annex 1 – Maps	11
Annex 2 – Cost Apportionment Schedule (CAS)	14
Annex 3 – Capital Expenditure Plan (CEP)	17
Annex 4 – Schedule of Costs	18
Annex 5 – Community Facilities Provision Analysis	22

Acknowledgement of Country

The Mayor, Councillors and staff of the City of Cockburn acknowledge the Whadjuk Nyungar people of Beeliar boodja as the traditional custodians of this land. We pay our respect to the Elders, past and present.

Treeby/Jandakot Development Contribution Plan Report

Note: This report does not form part of the planning scheme but provides the rationale and justification for the Development Contribution Plan (DCP), the calculation of costs, and the cost apportionment schedule specifying the costs for each owner.

Development Contribution Area

The Development Contribution Area (DCA) is shown on the Scheme Map as: 'DCA 15'

Purpose

The purpose of the DCP Report is to:

- a) enable the applying of infrastructure contributions for the development of new, and the upgrade of existing infrastructure which is required because of increased demand generated in the DCA
- b) provide for the equitable sharing of the costs of infrastructure and administrative items between owners
- c) ensure that cost contributions are reasonably required because of the subdivision and development of land in the DCA
- d) coordinate the timely provision of infrastructure.

The DCP provides for the sharing of costs associated with the provision of new community infrastructure (playing field and clubrooms) within Treeby East, as identified by the City of Cockburn Community Sport and Recreation Facilities Plan (2018-2033) and the Treeby District Structure Plan (December 2017).

The DCP relates to subdivision and development undertaken in the following planning areas:

- Development Area 20 (Solomon Road)
- Development Area 37 (Bartram Road)
- Development Area 41 (Ghostgum Ave)
- Development Area 43 (Lot 705 and 707 Armadale Road Treeby)
- Development Area 44 (Lot 5131 Jandakot Road Treeby, Lot 705 Armadale Road Treeby)

Period of the plan

15 years commencing 24 November 2020 to 30 June 2036.

The plan may also be extended for further periods (with or without modification) by

subsequent Scheme Amendments.

Operation of DCP

DCP 15 has been prepared in accordance with the provisions of the City of Cockburn Town Planning Scheme No. 3 (TPS 3) and State Planning Policy 3.6 - Infrastructure Contributions

(SPP 3.6). It came into effect upon the gazettal of Amendment 141 to TPS 3 on 24 November

2020.

DCP 15 operates in accordance with TPS 3 and requires landowners to make a financial

contribution towards the cost of community infrastructure in Treeby East.

The requirement to contribute under DCP 15 would typically arise as a condition of

subdivision approval, however it may occur through other arrangements as specified in

clause 5.3.14 of TPS 3.

DCP 15 is operational in the same area as DCP 13, which also relates to community

infrastructure, and DCP8 the Solomon Road Arterial Drainage System in Jandakot.

Landowners will be required to satisfy their contribution obligations under all DCPs.

Application requirements

Where an application for subdivision, strata subdivision, development or an extension of

land use is lodged which relates to land to which this plan applies, the local government shall take the provisions of the plan into account in making a recommendation on or

determining that application.

Items included in the plan

The following infrastructure items are included in the DCP as set out in Table 10 of TPS 3:

Treeby East Playing Field:

- The cost of land for the oval site is not included in the development contribution plan and will form part of the subdivider's minimum 10% public open space.
- The cost of works is the cost over and above that of providing a neighbourhood park, proportioned in the same way as set out in Table 1 below.
- Constructing a multiple use playing field space capable of accommodating either:
 - o 1 x senior size football oval; or
 - o 2 x rectangular fields

Table 1 Development Contribution Plan Elements and Proportions

Playing field element	Subdivider obligation	DCP15
Landscape Preliminaries	100%	
Site establishment and preliminaries	100%	
Clearing and earthworks	66.66%	33.33%
Fine grading to all soft and hard works areas		100%
Soil treatments and grading	66.66%	33.33%
External drainage to oval	100%	
Paving and hardscape	66.66%	33.33%
Turf	100%	
Trees and shrub plantings	100%	
Lighting (paths and oval and amenity lighting)		100%
Sports goals		100%
Playground equipment	100%	
Picnic furniture	100%	
BBQs (2) units	1 BBQ	1 BBQ
Drinking fountain (1)	1	
Bins (5)	2 bins	3 bins
Wooden bollards	100%	
Reticulation	100%	
Mature tree transplants		100%
Irrigation bore and pump	100%	
Iron filtration unit (1)	100%	
Power connection	100%	
Water supply	100%	
Consolidation (12 weeks) plus 2 years maintenance period	100%	

Treeby East Clubrooms

Is 100% of the cost of works to construct one single story clubroom building of 590m² with a 200m² verandah to be located on the same land as the playing field, including:

- flexible spaces to accommodate a range of potential clubs/sports
- The building shall include a standard level of finishes and amenities for a public building
- An associated car parking bays and access for 40 cars.

The City's Community Sport and Recreation Facilities Plan (2018-2033) identifies the demand for infrastructure funded through the DCP. This calculation excludes:

- The demand for a facility that is generated by the current population in existing dwellings; and
- The proportion of costs the subdivider of the land upon which the infrastructure will be located would ordinarily be obliged to cover through subdivision conditions.

The cost of infrastructure includes all the initial capital costs associated with the provision of the infrastructure item and excludes ongoing maintenance and operating costs of the infrastructure.

Maps detailing the proposed location of the infrastructure included within this DCP are included in <u>Location of Treeby East POS</u> and <u>Location of Treeby East POS on Lot 705</u> Armadale Road, Treeby

Estimated costs

The DCP overall estimated cost of the infrastructure works is **\$1,643,321** (as of 16 October 2023).

A detailed summary of the cost breakdown for each infrastructure item is included in <u>Table 2 Summary Sheet</u> and <u>Annex 3 – Capital Expenditure Plan (CEP)</u>.

Cost estimates have been based on the best information available to the city at the time from similar projects (where an Order of Probable Costs from a Quantity Surveyor or a recently tendered cost is available) or from a specific Quantity Surveyor's assessment or tender.

As provided for in the DCP, the cost of the infrastructure item will be reviewed at least annually. If during the year more detailed costings have been prepared, then these would be adopted in preference to broad based estimates. In all other instances the cost estimates will be adjusted to reflect current pricing and the cost indexed based on the Building Cost Index or other appropriate index as approved by an appropriately qualified independent person.

Method of calculating contribution

All landowners within DCP 15 shall contribute to community infrastructure to support new development within the Treeby District Structure Plan area.

The area which benefits from the infrastructure items can be seen in Scheme Map.

Contributions shall be calculated based on the number of new lots and/or dwellings created through the relevant subdivision or development application process, subject to:

- Existing dwellings on a lot or lots to be subdivided or developed will be exempt from the contribution.
- Land required for public roads, public open space, drainage, and other uses not including residential development will not be assessable in accordance with clause 5.3.9 of TPS 3.
- Where a lot may have further subdivision potential, for example as a grouped dwelling site, contributions will be sought at the next development approval stage where additional dwellings or lots are created.
- Contributions applying to development of aged or dependent persons dwellings or single bedroom dwellings shall be calculated on the number of dwelling units permitted prior to the application of the variations permissible under clause 5.1.1.C1.4. i (previously clause 5.1.3.A3.i) of State Planning Policy - Residential Design Codes.

Notwithstanding the definitions of 'lot' listed Schedule 1, for the purposes of calculating cost contribution liability within DCA 15, the term lot will be inclusive of green title, survey strata and built strata subdivisions.

Calculation of an owner's contributions will be based on the number of new dwellings or lots, multiplied by the applicable contribution rate for the suburb in which the land is situated, as follows:

Number of New Dwellings or Lots Proposed x Contribution Rate = Required **Development Contributions**

The adopted contribution rate for DCP 15 Treeby is \$1,255.91 and Jandakot \$939.04 per

new lot or dwelling, as outlined in Table 2 Summary Sheet.

Priority and timing of delivery

The Treeby East (playing field and clubrooms) is a major capital works project, the priority

and timing for which is determined by the following:

(a) City of Cockburn Strategic Community Plan Strategic Community Plan 2020-2030

previously the City's Plan for the District

(b) City of Cockburn Long Term Financial Plan (LTFP) 2020-21 to 2029-30 provides a ten

year view of the financial position of the City

(c) City of Cockburn Community, Sport and Recreation Facilities Plan 2018-2033

The design planning for this project is scheduled for 2027/28, and the physical construction

works are forecast to commence during the 2028/29 financial year.

Once the land is secured, the designs are completed and funding is confirmed, the

construction of the project will be considered for inclusion on the City's budget.

Details of the priority/timing can be seen in Annex 3 – Capital Expenditure Plan (CEP).

Note: these dates are subject to change.

Payment of contributions

Payment of contributions are in accordance with the provisions of clause 5.3.14 of TPS 3:

5.3.14.1 The owner, with the agreement of the local government, is to pay the owner's cost

contribution by

i. cheque or cash

ii. transferring to the local government or a public authority land in satisfaction of the

cost contribution

iii. the provision of physical infrastructure

iv. some other method acceptable to the local government; or

v. Any combination of these methods.

5.3.14.2 The owner, with the agreement of the local government, may pay the owner's cost contribution in a lump sum, by instalment or in such other manner acceptable to the local

government.

5.3.14.3 Payment by an owner of the cost contribution, including a cost contribution based upon estimated costs in a manner acceptable to the local government constitutes full and

final discharge of the owner's liability under the development contribution plan and the local government shall provide certification in writing to the owner of such discharge if requested

by the owner.

Review

The plan will be reviewed five years from the date of gazettal of the local planning scheme

or amendment to the local planning scheme to incorporate the plan, or earlier should the local government consider it appropriate, having regard to the rate of development in the

area and the degree of development potential still existing.

The estimated infrastructure costs as shown in the Cost Apportionment Schedule (CAS) will be reviewed at least annually to reflect changes in funding and revenue sources and indexed

be reviewed at least annually to reflect changes in funding and revenue sources and indexed based on the Building Cost Index or other appropriate index as approved by the qualified

person undertaking the certification of costs.

Annexes

1. Maps

2. Cost Apportionment Schedule (CAS)

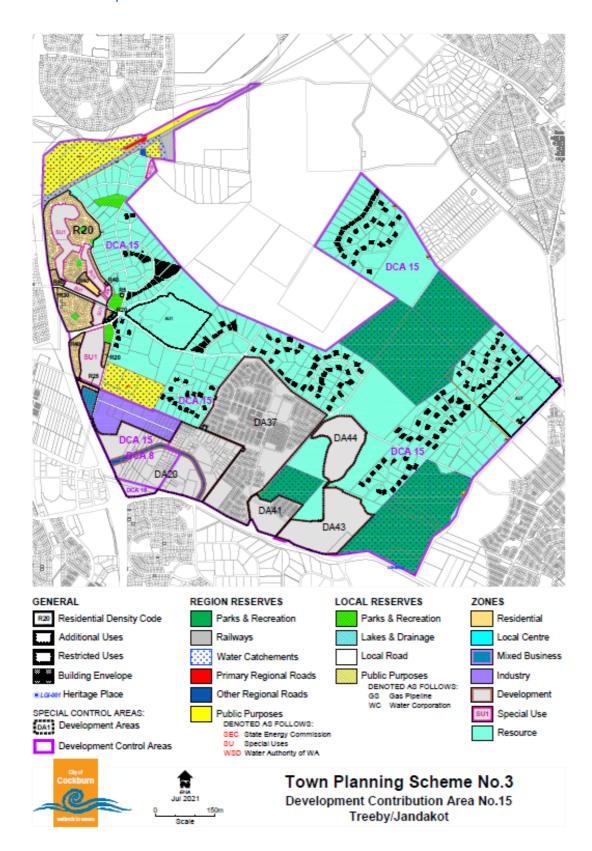
3. Capital Expenditure Plan (CEP)

4. Schedule of Costs

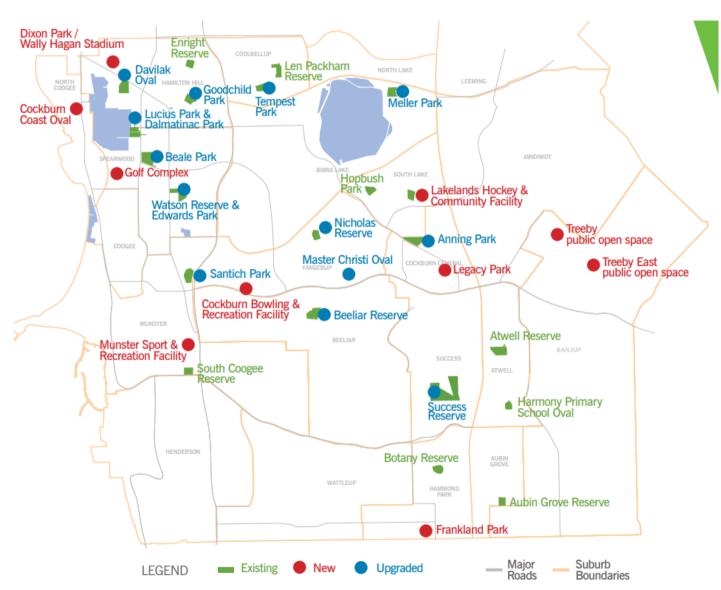
5. Community Facilities Provisions Analysis

Annex 1 - Maps

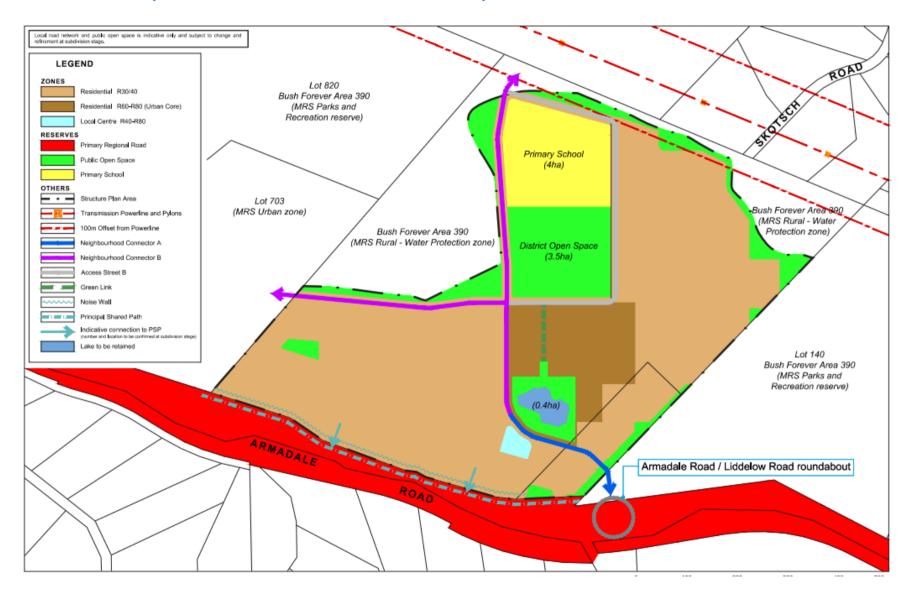
Scheme Map



Location of Treeby East POS



Location of Treeby East POS on Lot 705 Armadale Road, Treeby



Annex 2 – Cost Apportionment Schedule (CAS)

Table 2 Summary Sheet

DCA15		Cost Apportionment Schedule Treeby East Playing Field & Clubrooms								
Description	Est Total Cost to apportion excl. GST	Du's Existing	Muni share	Du's DCA	DCP Funding	Tree	by	Jar	ndakot	
	\$	%	\$	%	\$	%	\$	%	\$	
Playing Field	\$1,139,417	62.955	717,321	37.045	422,096	88.686	374,338.52	11.314	47,757.11	
Clubrooms	\$3,179,000	62.955	2,001,343	37.045	1,177,657	88.686	1,044,413.21	11.314	133,243.44	
Sport Lighting	\$380,000	100.000	380,000	37.045	0	88.686	0.00	11.314	0.00	
Contingency, Professional & Project Management fees	\$0	62.955	0	37.045	0	88.686	0.00	11.314	0.00	
Administration	\$43,569	0.00	0.00	100.00	43,569	88.686	38,639.08	11.314	4,929.47	
Total costs Less funds received Balance Future dwellings (as estimated 2020-2036) Dwellings created	4,741,986 1,750 662		3,098,665		1,643,321		1,457,390.81 339,629.36 1,117,761.45 1,552 662		185,930.01 0.00 185,930.01 198 0	
Remaining future dwellings Cost per Dwelling	1,088						890 1,255.91		939.04	

Table 3 Contribution Register

	Contributions Register											
	Property Details	Treeby					Jandakot					
Property #	Property adress	Development Description	# Lots	# additional lots	Invoice Amount	Invoice #	Date Paid	# Lots	# additional lots	Invoice Amount	Invoice #	Date Paid
6035286	Lot 9559 Abelia Road Treeby	13 grouped dwellings - Aspire stage 7	13	12	\$ 6,999.60	DevlCont20/163	15/12/2020					
6034608	Lot 112 Clementine Bvld	24 grouped dwellings - Aspire Stage 6	24	23	\$ 13,415.90	DevlCont20/166	16/12/2020					
6034551	Lot 9557 Turquoise BVLD	17 Lots subdivision - Calleya Stage 16B	17	16	\$9,332.80	DevlCont20/172	11/01/2021					
6030957	Lot 703 Ghostgum Ave	39 Lot s subdivision - Kara Estate Stage 1	39	38	\$22,855.48	DevlCont21/041	30/03/2021					
6034834	Lot 9056 Bluegrass Street	1 lot subdivision	1	1	\$601.46	DevlCont21/055	9/04/2021					
6036368	Lot 9000 Ghostgum Ave	36 Lots subdivision - Kara Estate Stage 2	36	36	\$21,652.56	DevlCont21/089	16/06/2021					
6036643	Lot 9001 Ghostgum Ave	37 lots subdivision - Kara Estate Stage 3	37	37	\$22,254.02	DevlCont21/125	30/09/2021					
6036643	Lot 9001 Ghostgum Ave	13 Lots subdivision Kara Estate Stage 3B (6A)	13	13	\$8,439.17	DevlCont 21/089	9/11/2021					
6037186	Lot 9003 Ghostgum Ave	70 Lots Kara Stage 4	70	70	\$45,443.30	DevlCont22/022	30/03/2022					
6030954	Lot 705 (255) Armadale Road	136 Lots - Stage 1 Lake Treeby	137	136	86,991.46	Devlcont22/046	22/06/2022					
6037574	Lot 9004 Lycaste Parade (DP424092)	Kara Estate Stage 5	65	65	42,197.35	DevlCont22/075	31/08/2022					
6037929	Lot 9100 (432) Torwood Ave Treeby (DP403474)	54 Lots Lake Treeby Stage 2	54	54	49,547.16	DevlCont22/106	15/12/2022					
6037574	Lot 9004 Lycaste Parade (DP424757)	Kara Estate Stage 6	33	33	30,278.82	DevlCont22/104	21/12/2022					
6038397	Lot 9101 Armadale Road Treeby	67 Lots - Lake Treeby Stage 3	67	67	61,475.18	DevelCont23/044	22/06/2023					
	Lot 9102L Everwell Way Treeby	61 Lots - Lake Treeby Stage 4	61	61		DevlCont23/085	27/09/2023					
	Interest				116.85							
2021/22	Interest				294.35							
	1	Totals	667	662	\$ 477,865.40			0	0	0		

Table 4 Administration Costs

Administration Costs

Administration costs including, costs to prepare and administer the Contribution Plan during the period of operation (incl. legal expenses, cost estimates, proportion of staff salaries for the purpose of administering the plan).

Date	Description								
26/03/2019	Preparation of Scheme amendment 141 - DCP15	\$	7,945.10						
27/11/2020	Consultant Costs	\$	3,200.00						
2020/21	Administration Cost	\$	8,679.68						
2020/21	Consultant Costs	\$	2,909.09						
2021/22	Administration Cost	\$	8,679.68						
2021/22	Audit Cost	\$	380.00						
2021/22	Consultant Costs	\$	1,800.00						
2022/23	Administration Cost	\$	8,000.00						
2022/23	Audit Cost								
2022/23	Consultant Costs	\$	1,975.00						
			·						
	Total Cost		\$43,569						

Annex 3 – Capital Expenditure Plan (CEP)

DCP Reserve balance as of 31/08/2023	*Value of credits	Interest earned on DCP funds 2021/22
340,501		294

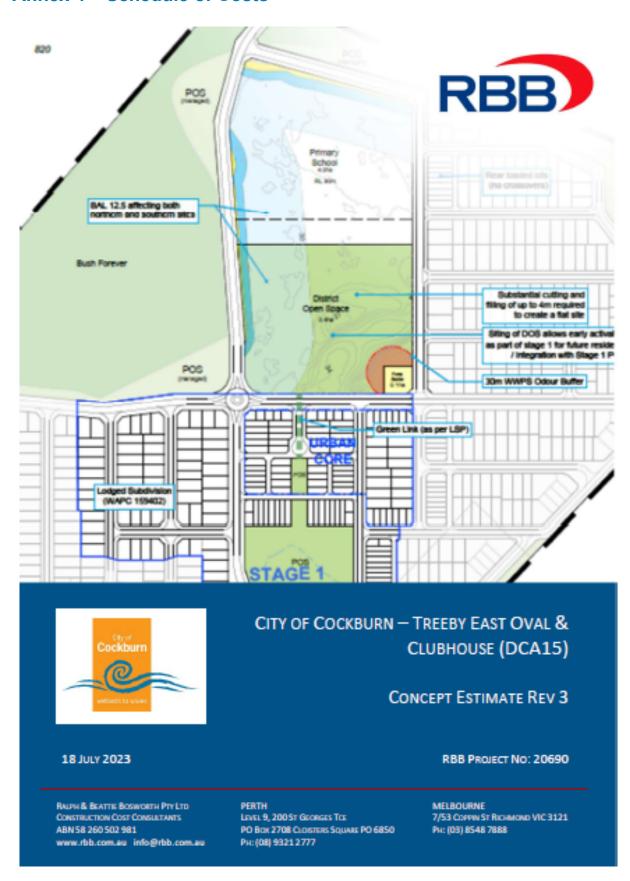
Items of infrastructure	Estimated Value	DCP funds expended so far	2024/25	2025/26	2026/27	2027/28	2028/29	DCP15 (37.045%)	Muni (62.96%)
Playfield and Clubroom	4,741,986						4,741,986	1,643,321	3,098,665
Total	4,741,986	0	0	0	0	0	4,741,986	1,643,321	3,098,665

note: this timeframe is subject to change

The following recurring annual payment obligation for DCA15 is not included in table above:

- costs to administer cost sharing arrangements
- valuations, professional fees for infrastructure cost estimates
- annual audit and administration costs.

Annex 4 – Schedule of Costs



CITY OF COCKBURN
DCP15 - TREEBY EAST OVAL & CLUBHOUSE
CONCEPT ESTIMATE REV 3



SUMMARY 18 July 2023

Ref	Scope				Total \$
		Fi	unctional Area (m2) Ra	te \$ /m2)	
1	Building Works - Clubhouse		790	3,338	2,637,000
2	External Works & Services - Clubhouse		1,500	361	542,000
3	Oval		40,000	174	6,946,000
4	Sub-Total				10,125,000
5	Planning Contingency	5%			510,000
6	Design Contingency	5%			530,000
7	Construction Contingency	5%			560,000
8	Client Contingency				Excluded
9	Relocation Costs and Disbursements				Excluded
10	Building Act Compliance				62,000
11	Headworks & Statutory Charges, allowance				Excluded
12	Land costs				Excluded
13	Public Art	1%			110,000
14	Loose Furniture and Equipment				Excluded
15	Professional Fees and Disbursements; Allowance	10%			1,170,000
16	Project Management and Disbursements; Allowance	2%			230,000
17	GROSS PROJECT COSTS (at current prices)				13,297,000
18	Escalation to construction commencement (assumed July 2024)				650,000
19	ESTIMATED TOTAL COMMITMENT (Excluding GST)				13,947,000
20	GST				1,394,700
21	ESTIMATED TOTAL COMMITMENT (Including GST)				15,341,700

NOTES

- 22 This estimate is based on Attachment One to the Request for Quote the Development Contribution Plan 15 (Treeby East Oval & Clubhouse)
 Report.
 - We note that the requirement for the clubhouse is a single storey building of 590m2 with a 200m2 veranda.
 - We note that the requirement for a multiple use playing field space is to be capable of accommodating 1no. senior size football oval or 2no. rectangular fields. This is estimated to be approximately 35,000m2.
 - We note that the requirement for 40 car bays to be incorporated into the design and carpark is estimated to be approximately 1,500m2
 - We have allowed for a sleeved building design where the site constraints permit.
- 23 The estimate is priced at those rates current at July 2023 and escalated to July 2024 (assumed date for tender).
- 24 We have adjusted the total contingency allowance to 15% (5% planning contingency, 5% design contingency and 5% construction contingency) to reflect the state Planning Policy 3.6.
- 25 We have apportioned the cost of oval including all playing field element into "Subdivider obligation" and "To be share through DCP15" as requested.
- 26 The following items are excluded from the Estimate.
 - Land and development costs
 - Major dewatering costs
 - Major services/infrastructure upgrade to site
 - Staging and out of hours works
 - Works outside the site boundary
 - Client contingency
 - GST
- 27 The estimate assumes the works will be procured traditionally that is, fully designed by suitably qualified consultants and through competitive tender. No allowance is made for alternative procurement methodologies.

DCP15 - TREEBY EAST OVAL & CLUBHOUSE CONCEPT ESTIMATE REV 3

18 July 2023

Tree	by East Oval & Clubhouse				
	Description	Unit	Quantity	Rate	Tota
	Building Works - Clubhouse				
28	Changerooms	m2	440	3,800	1,672,000
29	Kitchen	m2	50	4,100	205,000
30	Kitchen equipment	Item	1	150,000	150,000
31	Toilets / showers	m2	100	4,300	430,000
32	Terrace / verandah	m2	200	900	180,000
33	Sub-Total: Building Works - Clubhouse				2,637,000
	External Works - Clubhouse				
	Site Preparation				
34	Site strip, clearance and ground preparation	m2	1,500	12	18,000
35	Earthworks allowance	Item	1	15,000	15,000
36	Fine grading to all soft and hardworks areas	m2	1,500	7	10,50
37	Soil treatment and grading	m2	1,500	7	10,50
	Roads, Footpaths and Paved Areas				
35	New carpark, lighting and drainage (40 bays)	m2	1,500	100	150,000
	Landscaping and Improvement				
36	Soft landscape; allowance	Item	1	25,000	25,000
37	Sundry metalwork; allowance	Item	1	6,000	6,000
	Preliminaries				
38	Preliminaries	Item	1	30,000	30,00
38	Sub-Total: External Works - Clubhouse			55,555	265,000
	External Services - Clubhouse				
39	External water supply	Item	1	20,000	20,000
40	External sewer	ltem	1	20,000	20,000
41	External stormwater	ltem	1	35,000	35,00
42	External gas service	ltem	1	8,000	8,00
43	External light and power (assumed transformer required)	ltem	1	100,000	100,000
44	Headworks fees and charges; allowance	Item	1	60,000	60,000
45	Preliminaries	ltem	1	34,000	34,00
46	Sub-Total: External Services - Clubhouse				277,000
47	- Land and development costs				3,179,000

DCP15 - TREEBY EAST OVAL & CLUBHOUSE CONCEPT ESTIMATE REV 3

18 July 2023

	Description	Unit	Quantity	Rate	Total
	External Works - Oval				
	Site Preparation				
48	Site strip, clearance and ground preparation	m2	40,000	12	480,000
	Earthworks allowance	m3	8,500	42	357,000
	Fine grading to all soft and hardworks areas	m2	40,000	7	280,000
	Soil treatment and grading	m2	40,000	7	280,000
	Roads, Footpaths and Paved Areas		,		,
52	Decking / boardwalk	m2	1,000	550	550,000
	Paved areas - stone and concrete	m2	1,000	180	180,000
	Footpaths - segmented concrete / stabilised earth	m2	750	100	75,000
,4		1112	730	100	73,000
	Landscaping and Improvement				
	Trees, shrubs and planting	m2	3,250	90	292,500
	Mature tree transplants; allowance	No.	25	2,350	58,750
57	Turf to generic sport field layout	m2	35,000	40	1,400,000
58	Reticulation to landscaped area	m2	38,250	25	956,250
59	Irrigation bore and pump	ltem	1	90,000	90,000
60	Drinking fountain	No.	1	25,000	25,000
51	BBQs	No.	2	12,500	25,000
52	Bins	No.	5	7,500	37,500
63	Sports goals	Item	1	35,000	35,000
54	Picnic furniture	Item	1	90,000	90,000
55	Playground equipment	ltem	1	175,000	175,000
56	Wood bollards	ltem	1	30,000	30,000
67	Shade structure allowance	Note			Excluded
	<u>Preliminaries</u>				
58	Preliminaries	ltem	1	758,000	758,000
59	Sub-Total: External Works - Oval				6,175,000
	Euternal Sendens Ovel				
70	External Services - Oval External sewer	Note			NI/A
	External water services	Note Item	1	E0 000	N/A
	Iron filtration unit			50,000	50,000
_		Item	1	35,000	35,000
	External drainage to oval	Item	1	25,000	25,000
	- Land and development costs	ltem	1	30,000	30,000
	External light and power	ltem	1	90,000	90,000
/6	Sports lighting	Item	1	380,000	380,000
77	Headworks fees and charges; allowance	ltem	1	60,000	60,000
78 79	Preliminaries Sub-Total: External Services - Oval	Item	1	101,000	101,000 771,000

DCP15 - TREEBY EAST OVAL & CLUBHOUSE CONCEPT ESTIMATE REV 3

18 July 202

Treeby East Oval & Clubhouse

External Works Site Preparation 81 Site strip, clearance and ground preparation 67% 320,000 339 82 Earthworks allowance 67% 238,000 339 83 Fine grading to all soft and hardworks areas 0% - 100 84 Soil treatment and grading 67% 186,667 339 Roads, Footpaths and Paved Areas 67% 366,667 339 85 Decking / boardwalk 67% 366,667 339 86 Paved areas - stone and concrete 67% 50,000 339 87 Footpaths - segmented concrete / stabilised earth 67% 50,000 339	6 119,000 96 280,000 9 93,333 6 183,333 6 60,000
Site Preparation 81 Site strip, clearance and ground preparation 67% 320,000 33% 82 Earthworks allowance 67% 238,000 33% 83 Fine grading to all soft and hardworks areas 0% - 100 84 Soil treatment and grading 67% 186,667 33% Roads, Footpaths and Paved Areas 67% 366,667 33% 85 Decking / boardwalk 67% 366,667 33% 86 Paved areas - stone and concrete 67% 120,000 33%	6 160,000 6 119,000 96 280,000 6 93,333 6 183,333 6 60,000
Site Preparation 81 Site strip, clearance and ground preparation 67% 320,000 33% 82 Earthworks allowance 67% 238,000 33% 83 Fine grading to all soft and hardworks areas 0% - 100 84 Soil treatment and grading 67% 186,667 33% Roads, Footpaths and Paved Areas 67% 366,667 33% 85 Decking / boardwalk 67% 366,667 33% 86 Paved areas - stone and concrete 67% 120,000 33%	6 119,000 96 280,000 93,333 6 183,333 6 60,000
81 Site strip, clearance and ground preparation 67% 320,000 33 82 Earthworks allowance 67% 238,000 33 83 Fine grading to all soft and hardworks areas 0% - 100 84 Soil treatment and grading 67% 186,667 33 Roads, Footpaths and Paved Areas 67% 366,667 33 85 Decking / boardwalk 67% 366,667 33 86 Paved areas - stone and concrete 67% 120,000 33	6 119,000 96 280,000 93,333 6 183,333 6 60,000
82 Earthworks allowance 67% 238,000 339 83 Fine grading to all soft and hardworks areas 0% - 100 84 Soil treatment and grading 67% 186,667 339 Roads, Footpaths and Paved Areas 67% 366,667 339 85 Decking / boardwalk 67% 366,667 339 86 Paved areas - stone and concrete 67% 120,000 339	6 119,000 96 280,000 93,333 6 183,333 6 60,000
83 Fine grading to all soft and hardworks areas 0% - 100 84 Soil treatment and grading 67% 186,667 33 Roads, Footpaths and Paved Areas 67% 366,667 33 85 Decking / boardwalk 67% 366,667 33 86 Paved areas - stone and concrete 67% 120,000 33	280,000 6 93,333 6 183,333 6 60,000
84 Soil treatment and grading 67% 186,667 339 Roads, Footpaths and Paved Areas 85 Decking / boardwalk 67% 366,667 339 86 Paved areas - stone and concrete 67% 120,000 339	6 93,333 6 183,333 6 60,000
Roads, Footpaths and Paved Areas 85 Decking / boardwalk 86 Paved areas - stone and concrete 67% 366,667 339 120,000 339	6 183,333 6 60,000
85 Decking / boardwalk 67% 366,667 33 86 Paved areas - stone and concrete 67% 120,000 33	60,000
86 Paved areas - stone and concrete 67% 120,000 339	60,000
	,
87 Footpaths - segmented concrete / stabilised earth 67% 50.000 339	6 25,000
Landscaping and Improvement	1
88 Trees, shrubs and planting 100% 292,500 09	
89 Mature tree transplants; allowance 0% - 100	
90 Turf to generic sport field layout 100% 1,400,000 09	
91 Reticulation to landscaped area 100% 956,250 09	_
92 Irrigation bore and pump 100% 90,000 09	_
93 Drinking fountain 100% 25,000 09	
94 BBQs 50% 12,500 50%	
95 Bins 40% 15,000 609	,
96 Sports goals 0% - 100	
97 Picnic furniture 100% 90,000 09	
98 Playground equipment 100% 175,000 09	
99 Wood bollards 100% 30,000 09	_
100 Shade structure allowance Excluded	Excluded
Destination	
Preliminaries	
101 Preliminaries 100% 758,000 102 Sub-Total: External Works 5.125.583	1,049,417
102 Sub-Total: External Works 5,125,583	1,049,417
External Services	
103 External sewer N/A	N/A
104 External water services 50,000	
105 Iron filtration unit 35,000	_
106 External drainage to oval 25,000	_
107 - Land and development costs 30,000	
108 External light and power -	90,000
109 Sports lighting -	380,000
110 Headworks fees and charges; allowance 60,000	-
111 Preliminaries 101,000	
112 Sub-Total: External Services 301,000	470,000
113 Sub-Total Construction Cost 5,426,583	1,519,417

Annex 5 – Community Facilities Provision Analysis

The below provides an overview of the application of the Community Facilities Standards of Provision against the City's existing level of facility provision and future population forecasts.

This analysis has been used as a key part of the decision-making process in determining the required facilities to cater for the future growth of the Cockburn community.

Facility Type	Ratio	Existing Provisio n	Current Requireme nt	Required by 2026	Recommend ed Provision	Comment
Local and Neighbourhood Facilities						
Neighbourhood Sports Space	7,500	12	15.7	19.2	16	It is suggested that given the demand for sports spaces this provision may still represent an undersupply, however that this will be offset by the provision or a greater number of district level and regional open spaces.

Treeby East has the same catchment as the oval and facility in Treeby neighbourhoud, and is described in the Community Sport and Recreation Facilities Plan as:

Facility	Current provision	Design Criteria	Guidelines	It is
Neighbourhood Sports Space	Neighbourhood sports spaces are the basic unit of the park system and serve as the recreational and social focus of the neighbourhood. Focus is on providing informal, sports and reflective recreational options for all ages. Unique site character helps create a sense of place for the neighbourhood. Generally utilised as overflow sporting grounds.	Combined Clubroom/Change- rooms Sports Lighting Can be collocated with Neighbourhood Community Centre	1:7,500 1-5ha for population within 800m or 10 mins walk away	

projected the population within Treeby and Jandakot catchments to exceed 10,000 by 2036, this warrants 1 oval and clubroom.

The proportion of existing versus future dwellings in Treeby and Jandakot (as forecast until 2036) is shown below:

Dwelling Forecasts - id Consulting							
Suburb		2020	2036	Increase	% of Total Inc		
Jandakot		965	1,163	198	11.314		
Treeby		2,009	3,561	1,552	88.686		
	Total	2974	4724	1750			
	Percent	62.955		37.045			

Notes for updating Cost Contribution Schedule (as a minimum at the 5 year review - should also do each time the id data figures are updated relative to new census)

Grey cells are used to update the municipal v future dwelling units splits in Cost Contribution Schedule

Blue cells are used to update the proportion of each suburbs 'share'

Figure sources: for Jandakot (2020 and 2036) - Forecast ID

Figure sources for Treeby: 2020 figures based on DCP13 payments to date (O ctober 2020) as Forecast id does not capture vacant lots and dwellings under construction Figure sources for Treeby 2036 - Forecast ID

Based on the CSRFP guidelines above the area should be serviced by 3-4ha of sporting fields. The walkable catchment indicated is ambitions given some of the catchment (in Jandakot) is developed primarily as 1-2ha sized lots.

With approximately 2ha of playing field already completed within the Calleya estate to the west, the Treeby East field would round out the provision in line with the CSRFP servicing expectations.

Contact Us **City of Cockburn**

9 Coleville Crescent, Spearwood WA 6193

PO Box 1215, Bibra Lake DC Western Australia 6965

Telephone: 08 9411 3428 Fax: 08 9411 3444

Email: rlong@cockburn.wa.gov.au

City of Cockburn website: cockburn.gov.wa.au







